Smoldering Cypress Swamp Soils: Moisture Effects and Implications for Forest Structure

Adam C. Watts¹, Todd Z. Osborne¹, James R. Snyder², Leda N. Kobziar¹ ¹University of Florida, Gainesville, FL, USA, ²U.S. Geological Survey, Ochopee, FL, USA





Okefenokee Fire Burns 179,940 Acres

Blaze is expected to continue growing; number of active fires in Fla. drops.

By RUSS BYNUM The Associated Press

Published: Saturday, May 12, 2007 at 3:43 a.m. Last Modified: Saturday, May 12, 2007 at 9:50 a.m.

FOLKSTON, Ga. - A wildfire that has raced through the Okefenokee Swamp in southeast Georgia and into northern Florida has charred at least 179,940 acres - or 281 square miles since a lightning strike ignited it a week ago, firefighters said Friday.



Florida: County Line Fire grows to 35,000 acres

Posted on April 12, 2012 by Bill Gabbert



Russia's peatland fires seen burning for months

C Recommend Be the first of your friends to recommend this.



By Alister Doyle, Environment Correspondent OSLO | Thu Aug 12, 2010 3:30am EDT

(Reuters) - Some of Russia's smog-causing peatland fires are likely to burn for months, part of a global problem of drained marshes that emit climatewarming greenhouse gases, experts said on Wednesday.



>Tweet 0 f Share this In Link this digg Digg Email

Related News

Historic heat to dent Russian growth, fires rage Tue, Aug 10 2010

Russia fires cause "brown cloud," may hit Arctic Tue, Aug 10 2010

Death rate doubles in Moscow's heat crisis Mon, Aug 9 2010

Analysis: Pakistan floods, Russia heat fit climate trend Mon, Aug 9 2010

Japan to subsidize

Wildfire Research Confirms Health Hazards of Peat Fire Smoke

An EPA-led study finds associations between peat wildfire smoke and increased emergency room visits.

It may be tempting to breathe a sigh of relief if a rampant wildfire strays wide of your home. But don't breathe too deep; even if you can avoid the flames, you are not out of harm's way.

A research paper recently published by EPA shows that peat wildfire smoke can increase risk of serious respiratory and cardiovascular effects. This paper is the first to show an association between wildfire smoke and increased emergency room visits for symptoms of heart failure.

Peat EXIT Disclaimer is partially decomposed vegetable matter commonly found in wetland areas. Peat wildfires can smolder in the ground for months and are notoriously difficult to extinguish.



"A peat fire differs significantly from a forest fire or grassland fire where the fuel is timber or grasses," says Wayne Cascio, director of EPA's Environmental Public Health Division. "Peat fires burn at lower temperature, produce more smoke, and generate chemicals that are more irritating to the eyes and airways."

Published on Monday, February 27, 2012 by Common Dreams

There Will Be Fire: The 'Carbon Bomb' 'Waiting to Be Ignited'

Scientist: With climate change fires will become more frequent, more intense and harder to stop.

- Common Dreams staff

"We are going to see more fire in (the) future, that's the bottom line." "A warmer world's going to see more fire."

This eery warning comes from Mike Flannigan, a senior research scientist with Natural Resources Canada and professor at the University of Alberta, at the annual meeting of the American Association for the Advancement of Science. He says that fires will become more frequent, more intense and harder to stop.

Indonesia Peat Fires May Fuel Global Warming, Experts Say

John Roach for National Geographic News November 11, 2004

As they have every dry season for the last 20 years, once lush tropical peatlands in Indonesia smoldered for weeks this year, leaving the region cloaked in a thick, carbon-rich haze.

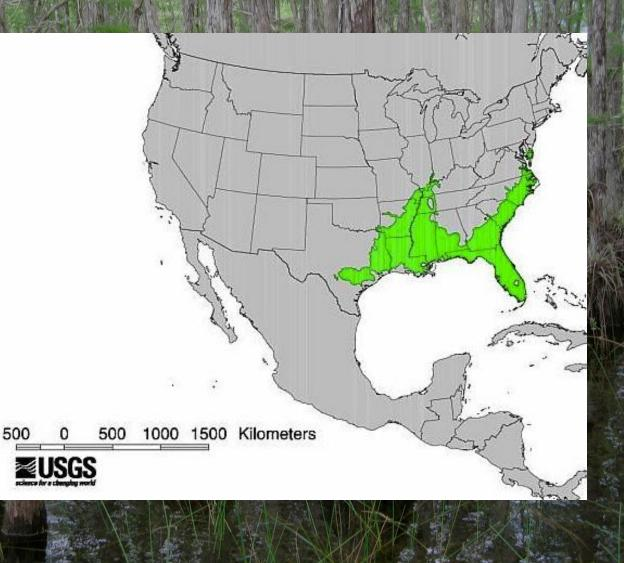






Occurrence of cypress swamps in US

(includes Taxodium distichum var. distichum and T. Distichum var. imbricarium)









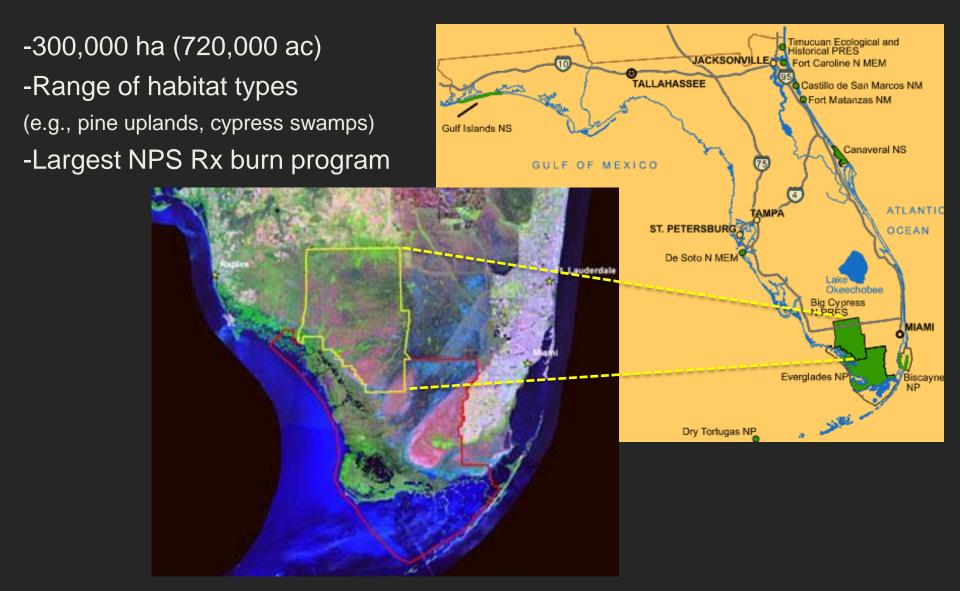


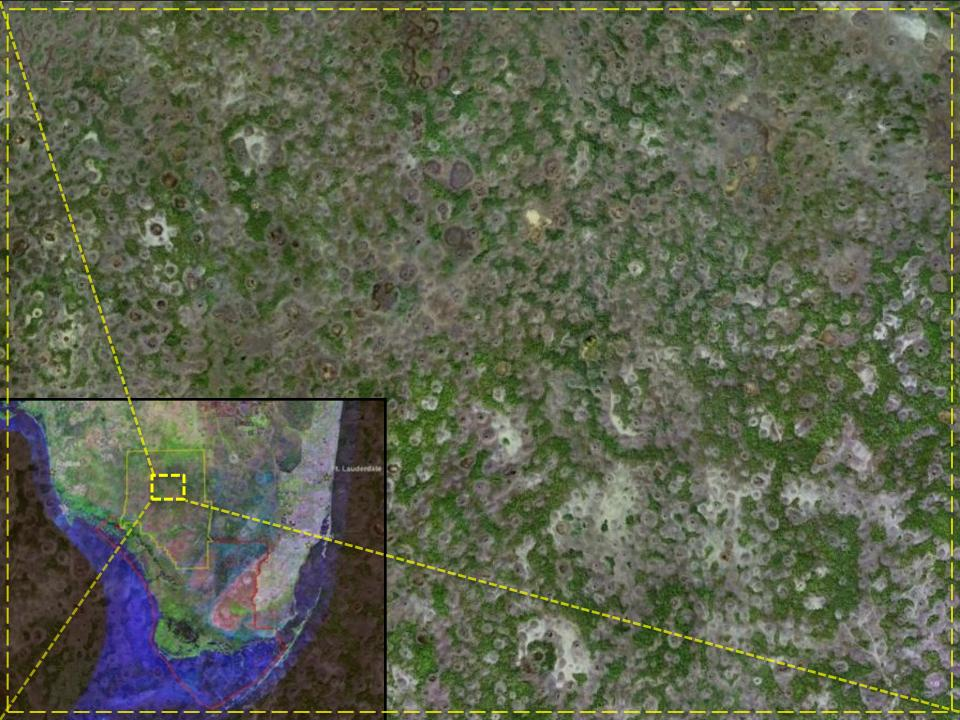
Objectives and Hypotheses:

What are influences of SM and SOC on smoldering combustion?

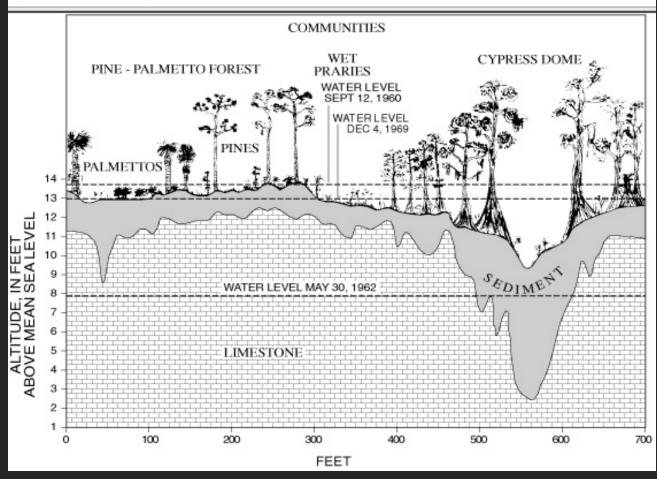
- Negative influence of moisture on combustion;
- Positive relationship between SOC and combustion.
- 2. Is there a relationship between landscape position and SM or SOC?:
 Increasing SM and SOC toward patch centers (i.e., with increasing DFE).
- 3. What are implications for potential carbon release from extensive smoldering fires?

Big Cypress National Preserve



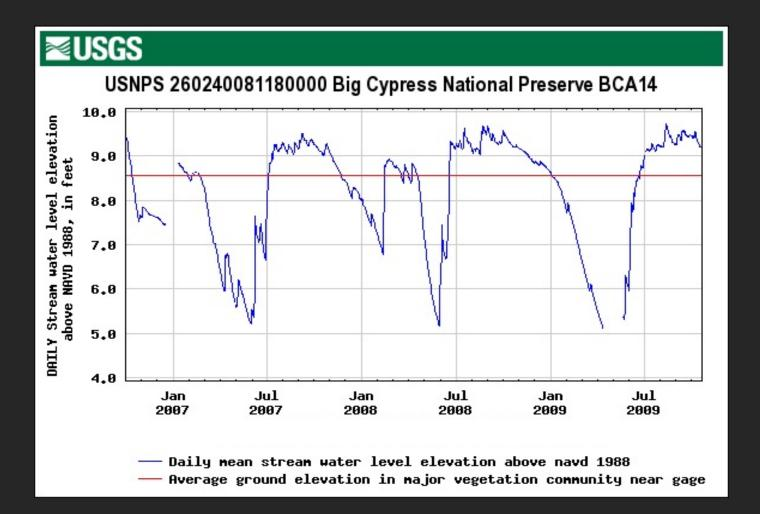


Typical cypress dome geomorphology, architecture



from Macpherson (1974)

Seasonal precipitation distribution: Rainy & Dry seasons



Methods

- 1. Lab combustion: 14 peat "monoliths."
- 2. Landscape position and SM, SOC: 134 samples from 34 cypress domes.
- 3. Scaling-up: landscape blocks; volumetric samples.



Methods

- 1. Lab combustion: 14 peat "monoliths."
- 2. Landscape position and SM, SOC: 134 samples from 34 cypress domes.
- 3. Scaling-up: landscape blocks; volumetric samples.



Results I.

-Little correlation between SM in upper and middle 10cm strata

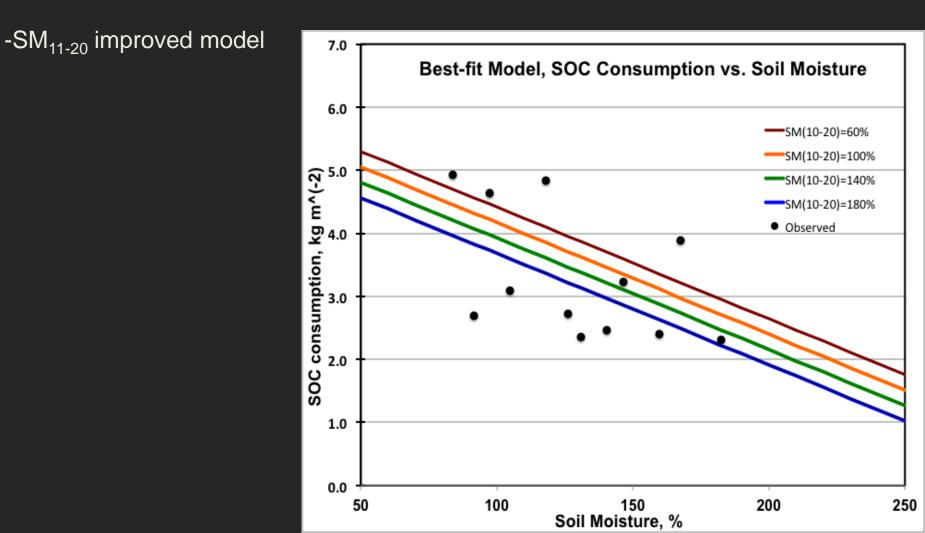
-Strong correlation between middle and lower layers.

- No predictors of post-fire change in soil surface (DOB, "depth of burn").

Soil Profile	SM,	SOC,	Mineral	Combustion	SOC Loss,
Depth	%	%	Content, %	Depth, cm	g cm ⁻¹
0 - 10 cm	131.2 (51.4)	29.8 (6.7)	22.7 (9.8)		
11 - 20 cm	134.9 (58.1)	19.7 (7.7)	51.2 (19.1)		
21-30 cm	96.2 (36.3)	13.1 (8.6)	67.4 (21.3)		
Overall				8.9 (5.2)	0.785 (0.092)

Results II.

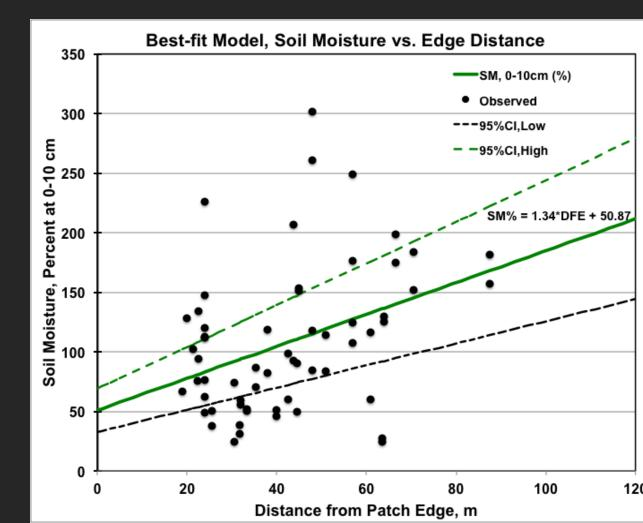
- Negative relationship between SM_{0-10} and SOC loss



Results III.

- Predictive relationship between DFE and SM₀₋₁₀.

- No relationship between edge distance and SOC.



Results IV.

- High variation in organic-soil area among landscape blocks
- Emissions estimates of $2.8 5.6 \text{ kg m}^2$ (mean 4.18 kg m^2).

Landscape	Number of	Mean (s.d.)	Depression	Mean Estimated
Block	Cypress Domes	Dome size, ha	area, ha (%)	SOC Consumption, Mg
DL	60	0.47 (0.31)	28.11 (12.5%)	1175.0
LS	45	0.25 (0.35)	11.02 (4.9%)	460.6
RP	60	0.58 (0.42)	34.89 (15.5%)	1458.4





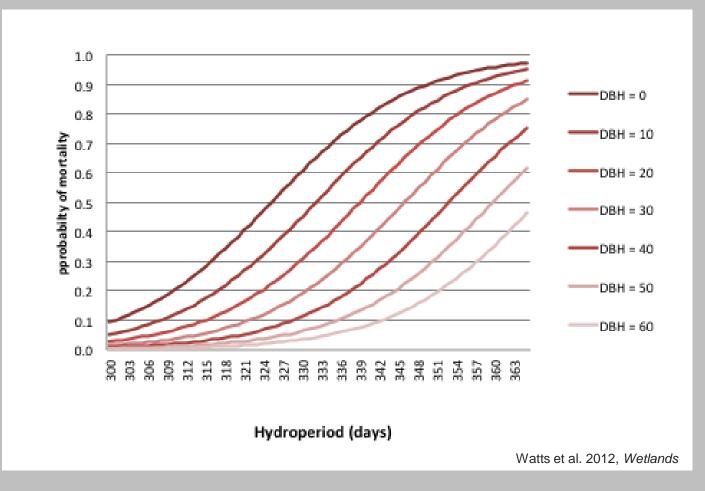
Conclusions.

- Cypress peat can smolder at SM over 200%.
- SOC consumption, rather than DOB, may be better measure of smoldering in cypress peat.
- SOC loss from cypress peats may be greater than 1997 Kalamantan fires in Indonesia.
- First attempt to measure smoldering and emissions in cypress soils.





Post-fire cypress mortality increases with hydroperiod





With Gratitude:







Alex Kattan, Marissa Streifel <u>USGS:</u> Ken Rice <u>NPS:</u>

<u>UF:</u>

Bill Evans, John Nobles, Caroline Noble, Nate Benson





